
Appendix 11 Green Infrastructure Location Map

These maps shows the positions of Hedgerows, Green Screens, Lanes and Riverbanks as listed in Appendix 10 and are relevant to Policy B-6, Little Dunmow Neighbourhood Plan



Hedgerow 1 - Station Road

What 3 words— insect.weeknight.deflect





Hedgerow 2—Central paddocks

What 3 words—complains.tearfully.st<u>ea</u>lthier







Hedgerow 5 Village recreation ground

What 3 words—protect.affirming.geology





Green screen 1 Flitch Green boundary



What 3 words—staining.ferrets.rook

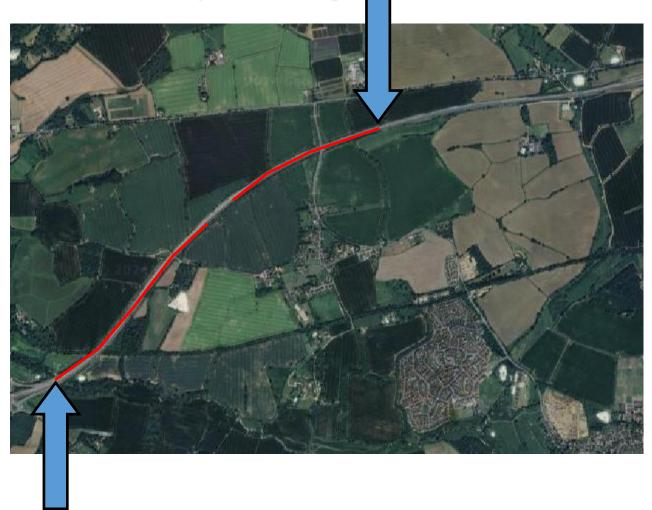
Green screen 2 Trees along footpath 25





Green Screen 3 Trees along the A120

What 3 words— moved.petulant.slimming



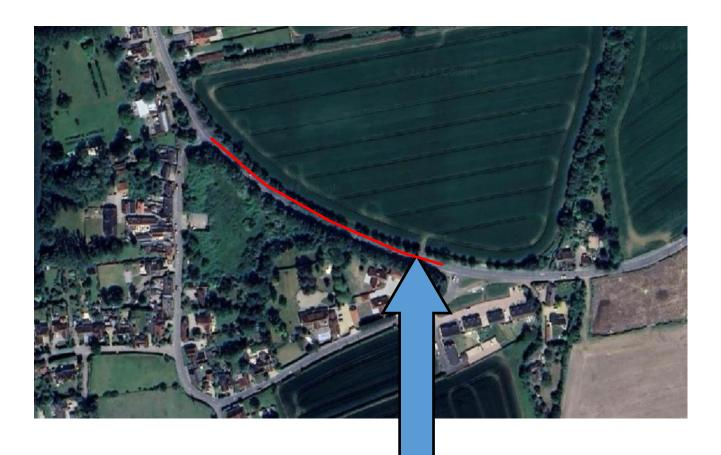
What 3 words— offerings.hormones.twist

Green Screen 4 River Chelmer

What 3 words— offerings.hormones.twist



Green screen 5 Station rd Little Dunmow By-pass



What 3 words—threaded.flicks.petted



Green Space 7



What 3 words— scorecaed.splint.same



Green Screen 7 Between the Flitch Way and Charles Moore Place

What 3 words— requiring.cloathed.strictly



Green Screens 7 Brookend Road

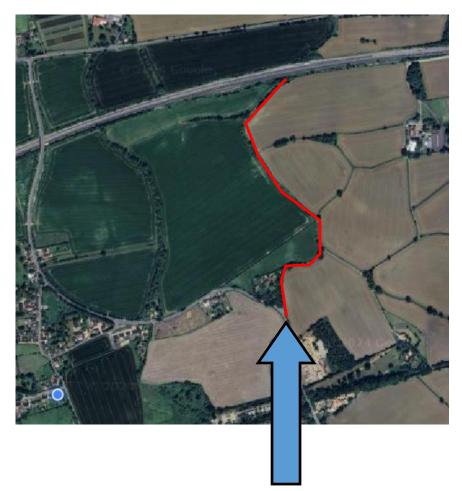
What 3 words— enhanced.tanks.canal



What 3 words— left.joked.summit



Lanes—L1 Bramble Lane



What 3 words— universal.marathon.king



Lanes L2 Flitch Way

What 3 words— mutual.slipped.arranger

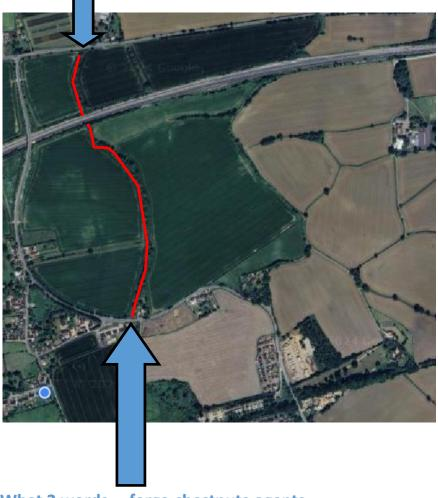


What 3 words— brilliant.with.wager

Lanes—L3

Clay Lane

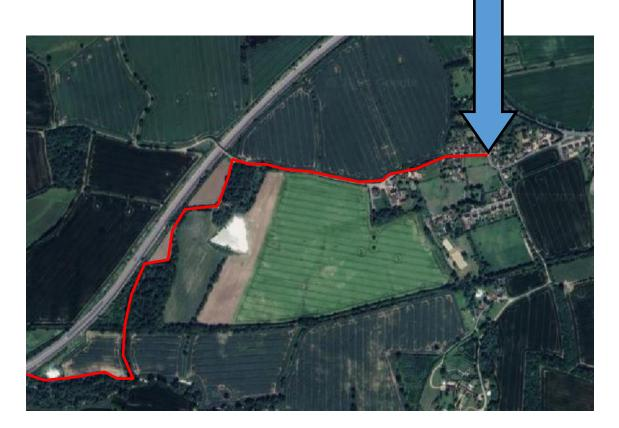
What 3 words— clipped.likening.scariest



What 3 words— forge.chestnuts.agents

Lanes L4 Grange Lane

What 3 words complains.tearfully.stealthier



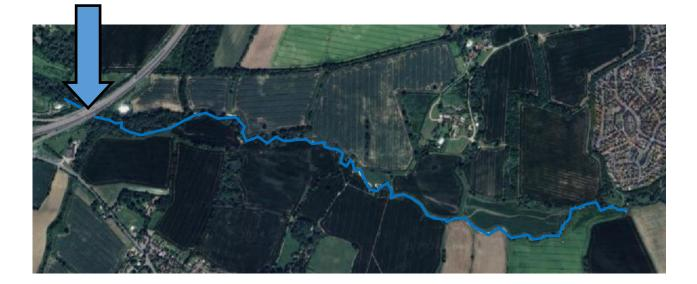
Lanes L5 Brook Street

What 3 words scariest.motorist.airship



Riverbanks RB1 The Chelmer

What 3 words—dust.tadpoles.ridiculed



Riverbanks RB2 Stebbing Brook



What 3 words—burns.slogans.glorified